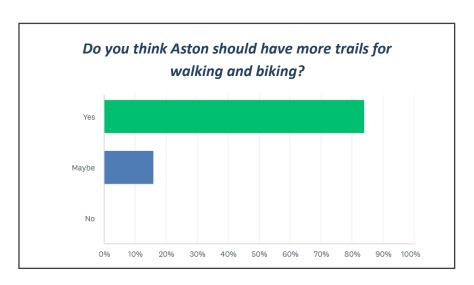
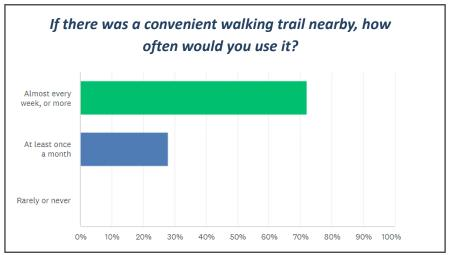
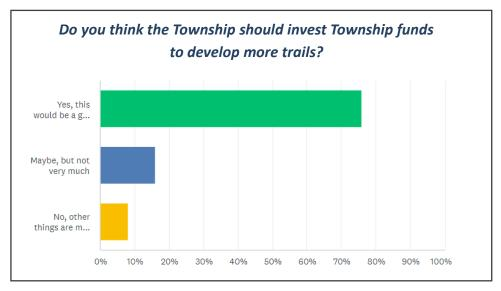




**Prior Planning** 



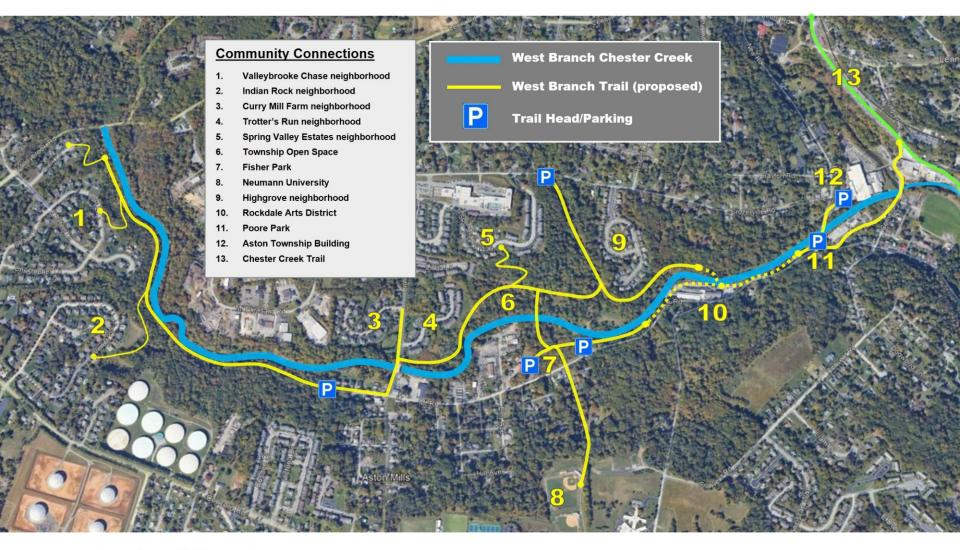




#### **Public Opinion Survey**



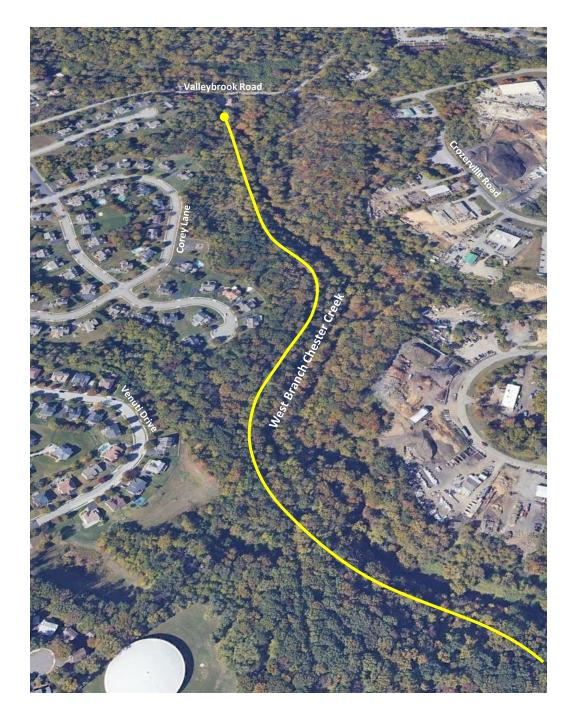
**Location Plan** 



**Trail Connections and Access Points** 

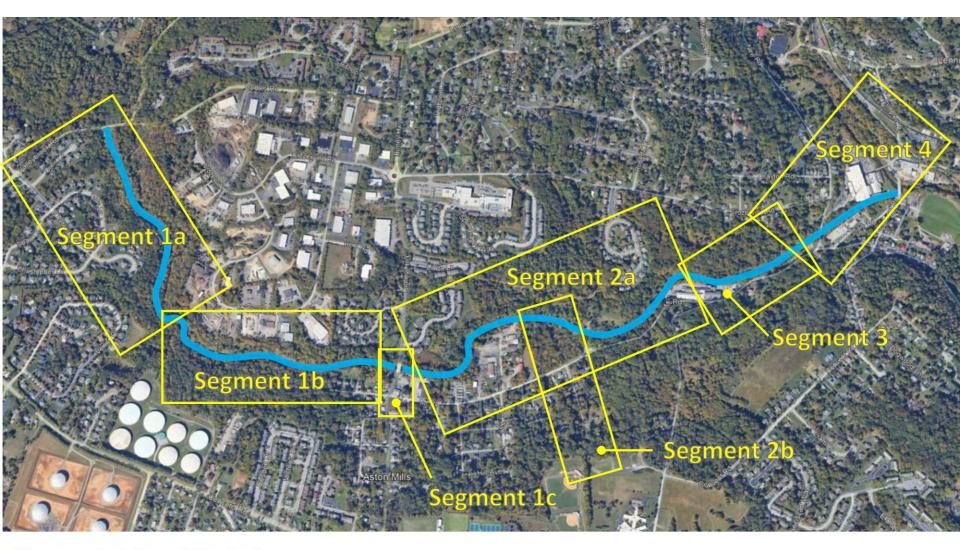
### **Trail Setting**

**Wooded** and scenic

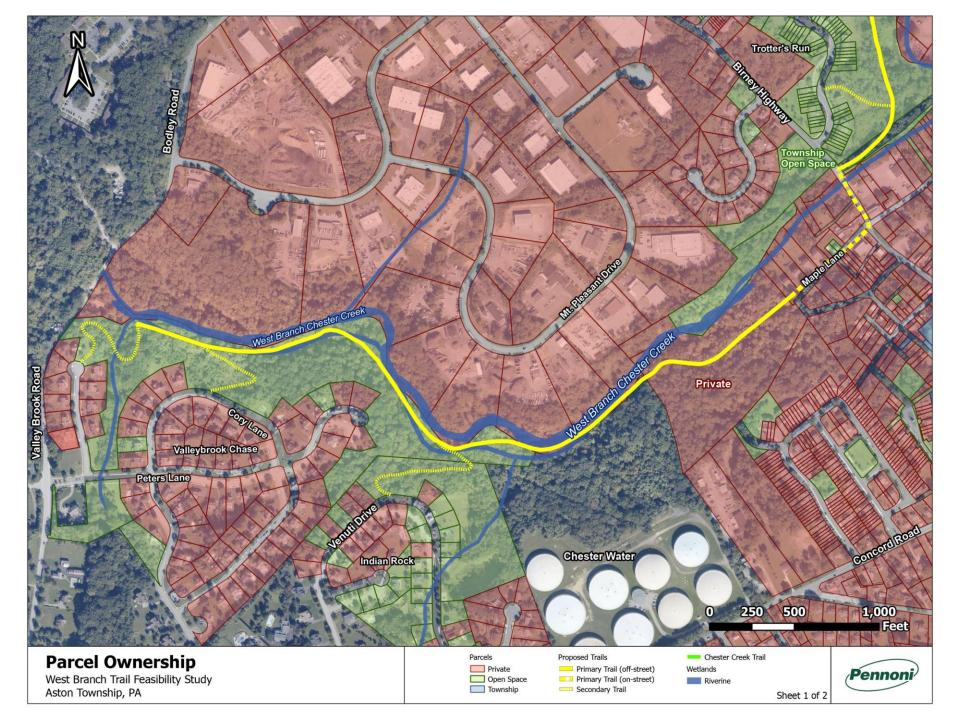




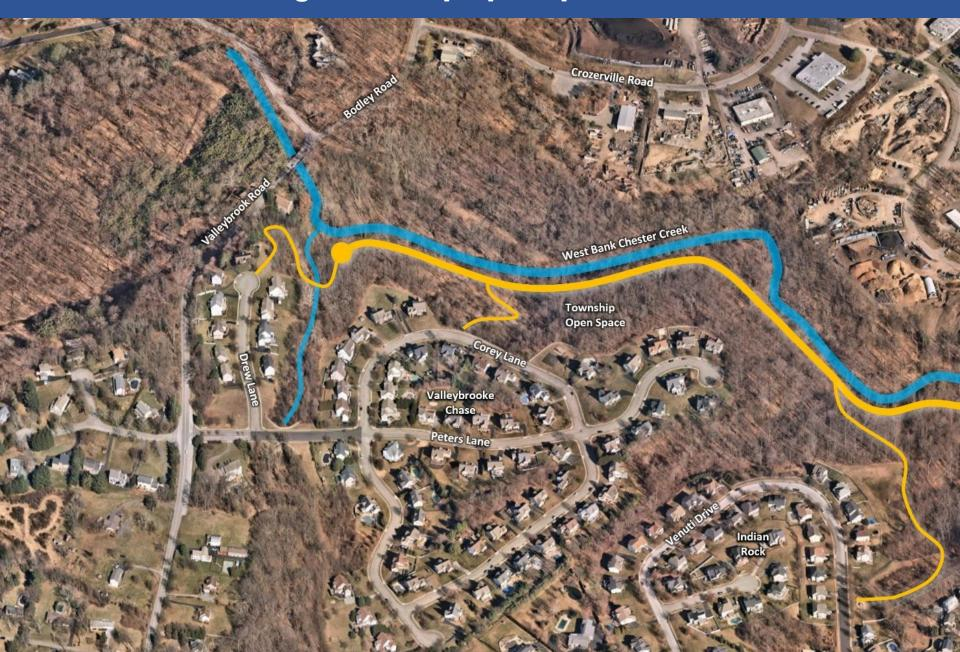




**Recommendations Key Plan** 



Segment 1a:
Creekside Trail Through Township Open Space



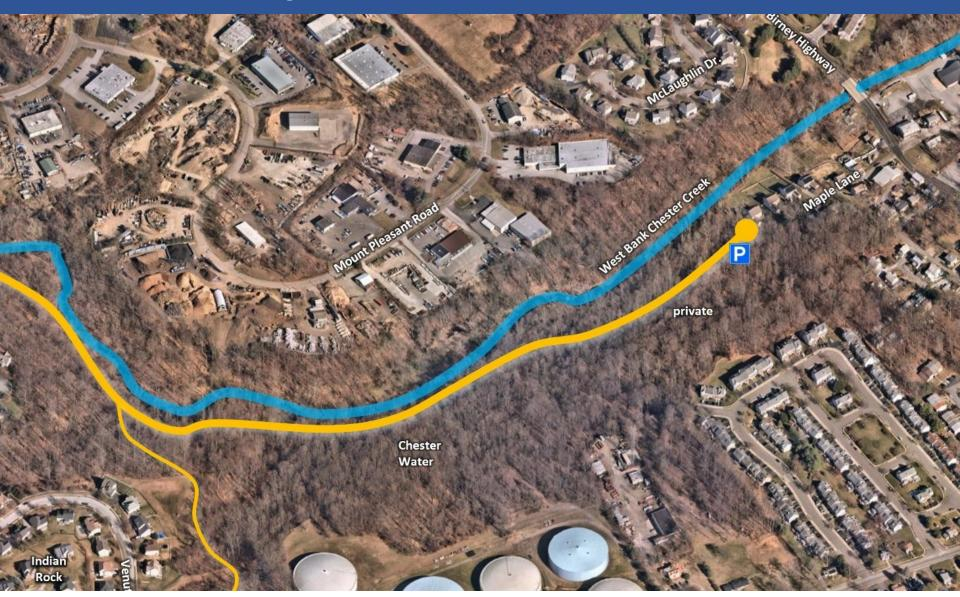








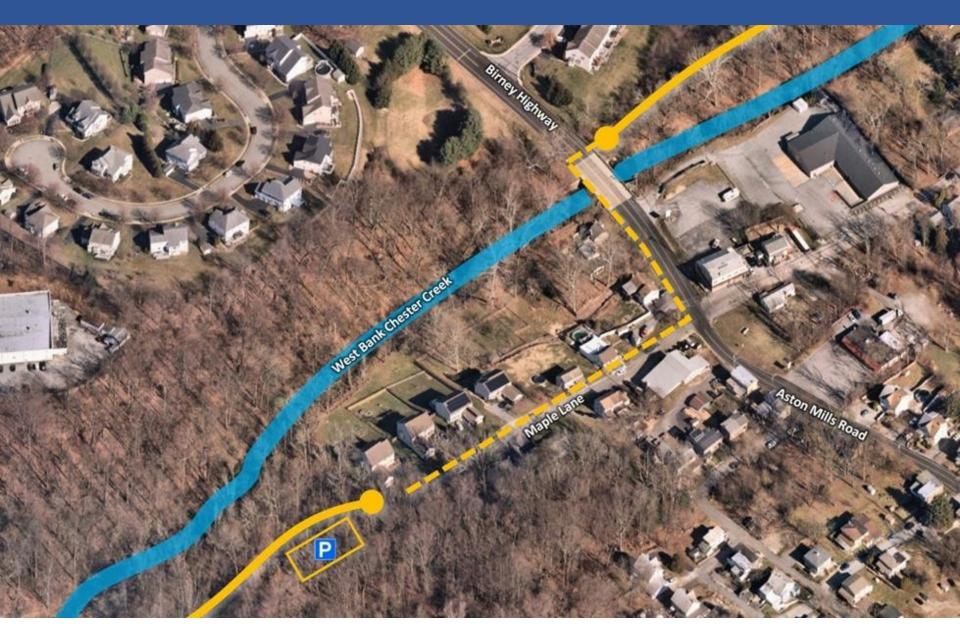
Segment 1b:
Woodland Trail to Maple Lane



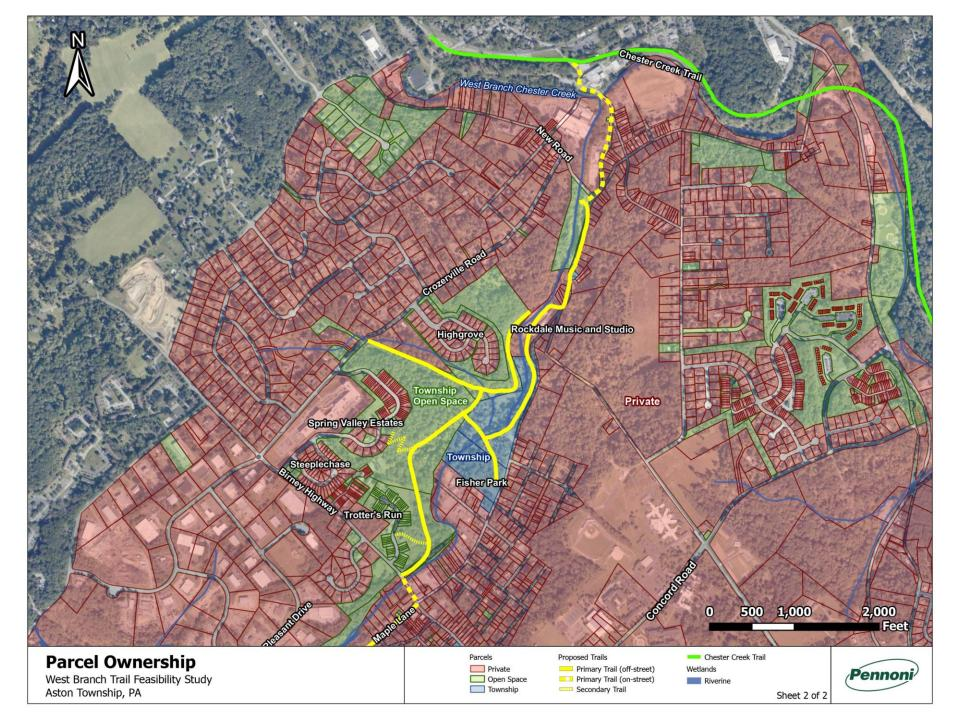




Segment 1c:
Maple Lane to Birney Highway



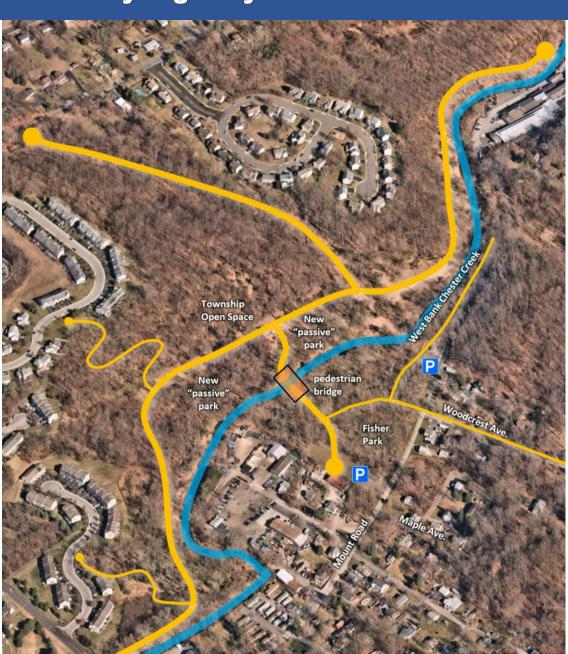




# Segment 2a: Township Open Space East of Birney Highway

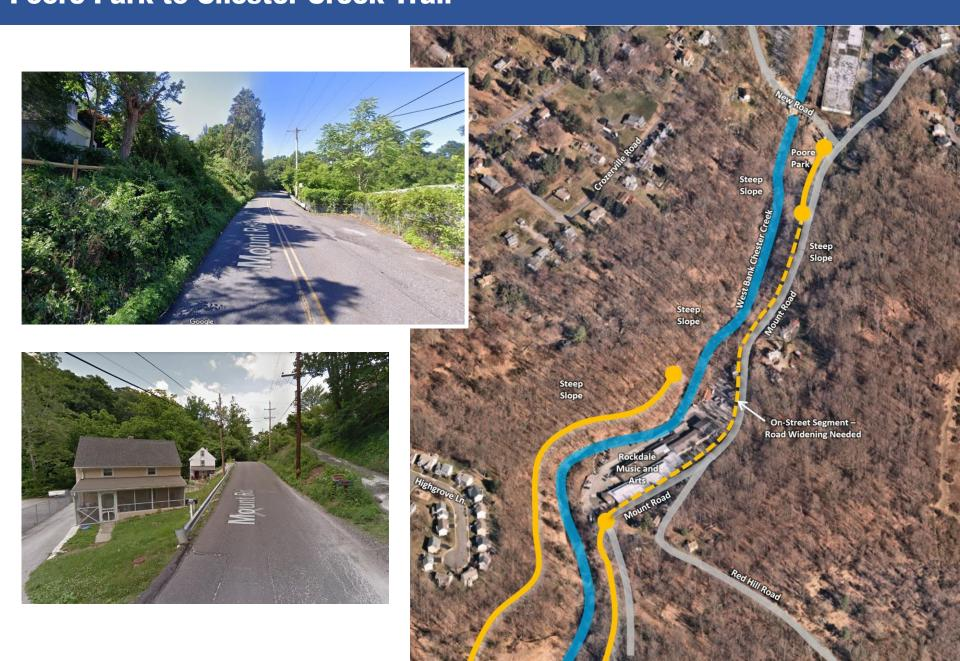








## Segment 3: Poore Park to Chester Creek Trail



# Segment 4: Poore Park to Chester Creek Trail















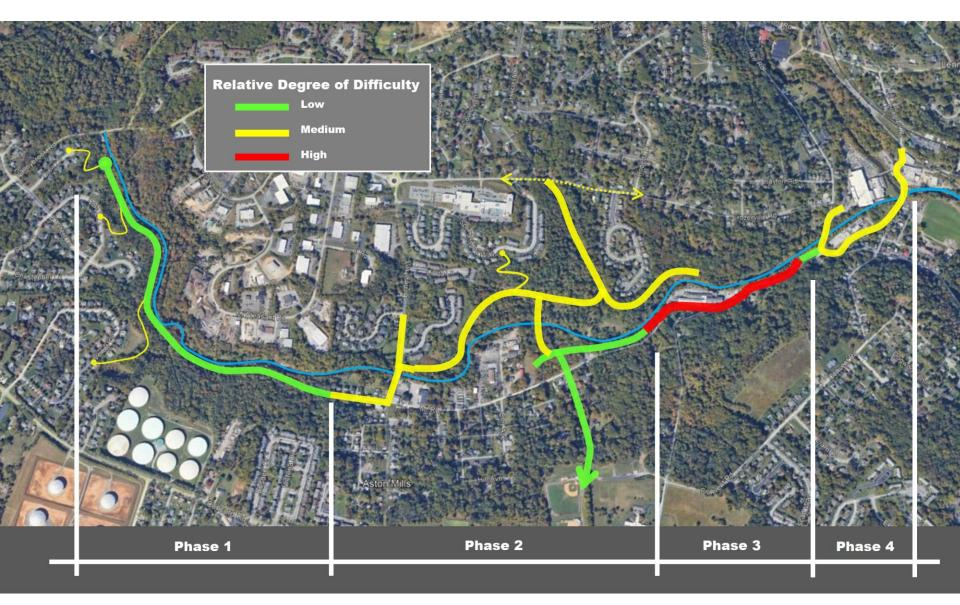












Relative Degree of Difficulty and Phasing Plan





